
2022 CARTOGRAPHY CATALOG

GARMIN.

NAVIONICS



CARTOGRAPHY AND APPS

THE BEST OF GARMIN WITH THE BEST OF NAVIONICS

Whether you're adventuring on the high seas, cruising an intercoastal waterway, fishing on your new favorite freshwater lake or piloting a commercial workboat, your chartplotter deserves the best, most up-to-date cartography and navigation data available. Since Garmin and Navionics came together, we have been combining the best of our data and technology to produce superior cartography products for boaters all over the world. And now, with Garmin and Navionics integrated mapping solutions, we're making it even easier to choose the navigation features that best match your plotter, your priorities and your price range.

Map coverage areas are now aligned across standard and premium cartography for all Garmin- and Navionics-branded products — with combined coastal and lake content, making it simple to access the map areas you want. See all the best places that water can take you. And plot your course with the world's No. 1 choice in marine mapping*.



GARMIN NAVIONICS+™ CARTOGRAPHY

FEATURING NAVIONICS DATA Worldwide coverage available

INTEGRATED CARTOGRAPHY FOR GARMIN CHARTPLOTTERS

You haven't seen Garmin cartography like this before. With integrated Garmin and Navionics content, it renders a whole new look and feel on your chartplotter¹ with a vibrant color palette and popular Navionics-style chart presentation. For offshore or inland waters, this all-in-one solution offers detail-rich mapping of coastal features, lakes, rivers and more — with shaded depth contours and access to daily updates via the ActiveCaptain® app. Advanced Auto Guidance+ technology² offers a suggested dock-to-dock path to your destination. And multiple shading options aid in shallow water navigation and make it easy to select depth ranges for the best fishing spots. Downloadable NOAA raster imagery³ is also available for those who want the familiar look of paper charts.



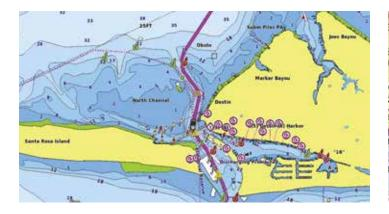
ADVANCED CHART DETAIL

Integrated Garmin and Navionics content, with an updated color palette and Navionics style appearance, offers exceptional coverage, clarity and detail on your chartplotter.



DETAILED CONTOURS

Up to 1' contours provide a more accurate depiction of bottom structure so you can catch more fish and navigate with confidence.



AUTO GUIDANCE+

For smoother, more detailed routes, built-in Auto Guidance+ technology¹ uses your desired depth and overhead clearance, along with chart data and frequently traveled routes, to calculate a suggested path to follow from dock to dock even faster.



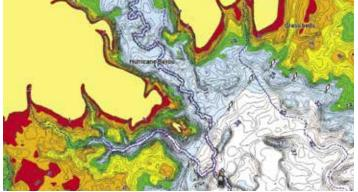
RASTER CARTOGRAPHY

Download NOAA raster charts via the ActiveCaptain® app to your compatible smartphone and then sync to your chartplotter.



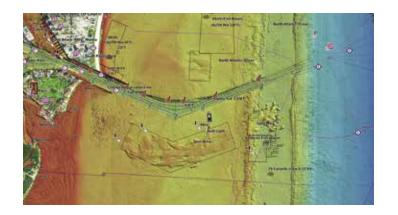
SHALLOW WATER SHADING

Shallow water shading for a user-defined depth gives a clearer picture of shallow waters to avoid when navigating.



DEPTH RANGE SHADING

Select high-resolution depth range shading for up to 10 depth ranges to view your target depth at a glance.



HIGH-RESOLUTION RELIEF SHADING


Highly detailed shading that combines color and shadow to provide an easy-to-interpret, clearer view of bottom structure than contour lines alone.

GARMIN NAVIONICS VISION+" CARTOGRAPHY

FEATURING NAVIONICS DATA Worldwide coverage available

PREMIUM CARTOGRAPHY FOR GARMIN CHARTPLOTTERS

Our premium cartography solution for Garmin devices adds even more graphical content and visual dimension to the standard Garmin Navionics+ feature set. Covering offshore and inland waters, this all-in-one mapping package offers access to daily updates and lets you navigate seamlessly with such additional on-screen aids as high-resolution relief shading, 3D perspective views, and overhead visual reference from aerial photography and satellite imagery. Enhancing your situational awareness, these extra features help you navigate unfamiliar waters, marinas, shorelines, ports and more with confidence.



SONAR IMAGERY

The sonar imagery feature reveals bottom hardness clearly and in contrasting color, highlighting both subtle and dramatic transition areas on select U.S. lakes.




HIGH-RESOLUTION SATELLITE IMAGERY

High-resolution satellite imagery overlaid with navigational charts gives you a realistic view of your surroundings — ideal for entering unfamiliar harbors or ports.



AERIAL PHOTOGRAPHY

Aerial and surface photography of ports, bridges, docks, navigational landmarks and more provides a better sense of your surroundings above the waterline.



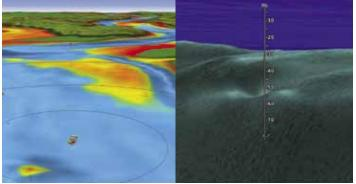
SIDE SCAN IMAGES

Check out submerged features such as fallen timber, fish attractors, wrecks, potential hazards and more.



DYNAMIC LAKE LEVEL

For inland lake navigation, you can adjust the map to the current water levels to see which areas are accessible or too shallow to explore.



RN VIFWS

MarinerEye and FishEye views provide 3D representations of the surrounding area above and below the waterline.

— D8

BLUECHART® COASTAL CHARTS

FEATURING NAVIONICS DATA Worldwide coverage available

BLUCHART G3

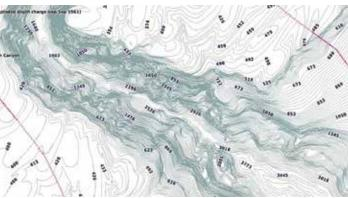
Experience unparalleled coverage and brilliant detail when you're on the water. BlueChart g3 coastal charts provide exceptional coverage, clarity and detail with integrated Garmin and Navionics content.

The charts also calculate suggested routes with Auto Guidance¹.



ADVANCED CHART DETAIL

Highly detailed charts with Navionics data help mariners guide their boats in and out of port with confidence.



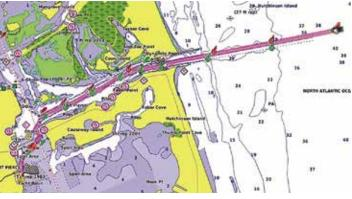
DETAILED CONTOURS

Up to 1' contours provide a more accurate depiction of bottom structure for improved fishing charts and enhanced detail in swamps, canals and port plans.



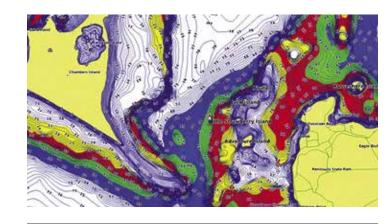
RASTER CARTOGRAPHY

Download NOAA raster areas for free via the ActiveCaptain® app to provide enhanced clarity and consistency.



AUTO GUIDANCE

Auto Guidance¹ technology calculates a suggested route to your destination.



DEPTH RANGE SHADING

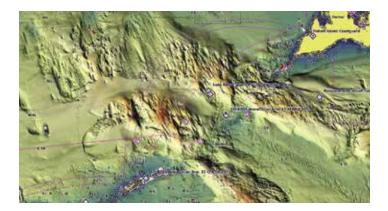
Select depth range shading for up to 10 depth ranges to view your target depth at a glance.

¹Auto Guidance is for planning purposes only and does not replace safe navigation operations

BLUECHART® G3 VISION

FEATURING NAVIONICS DATA

BlueChart g3 Vision includes all the reliability, functionality and integrated Garmin and Navionics content of BlueChart g3 while adding even more exceptional features, such as high-resolution relief shading, to help you along your journeys.



HIGH-RESOLUTION RELIEF SHADING

Highly detailed shading that combines color and shadow to provide an easy-to-interpret, clearer view of bottom structure than contour lines alone.



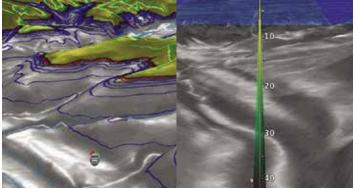
AERIAL PHOTOGRAPHY

Pictures show exceptional detail of many ports, harbors and marinas. This is ideal when entering unfamiliar ports.



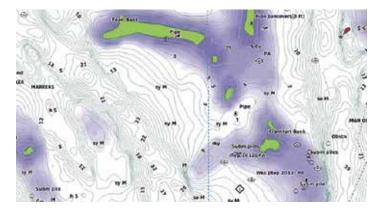
HIGH-RESOLUTION SATELLITE IMAGERY

High-resolution satellite imagery overlaid onto navigational charts provides a realistic view of your surroundings.



3D VIEWS

MarinersEye and FishEye views provide 3D representations of the surrounding area above and below the waterline.



SHALLOW WATER SHADING

Shallow water shading for a user-defined depth gives a clear picture of shallow waters to avoid.

Auto Guidance is for planning purposes only and does not replace safe navigation operations

LAKEVÜ INLAND MAPS

FEATURING NAVIONICS DATA

LAKEVÜ G3

LakeVü g3 inland maps provide exceptional coverage, clarity and detail with integrated Garmin and Navionics content. The charts also display suggested routes with Auto Guidance¹. You'll get coverage on more than 18,000 lakes with up to 1' contours.



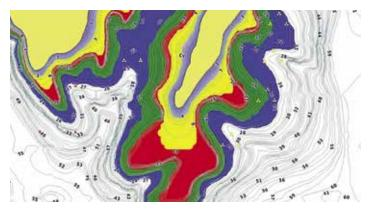
1' CONTOUR

Up to 1' contours provide a detailed and clear view of the lake floor so you can catch more fish and navigate with confidence.



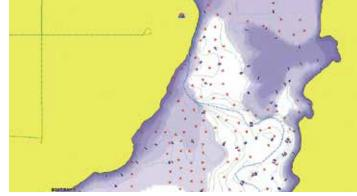
AUTO GUIDANCE

Auto Guidance¹ technology calculates a suggested route to your destination.



DEPTH RANGE SHADING

High-resolution depth range shading for up to 10 depth ranges.

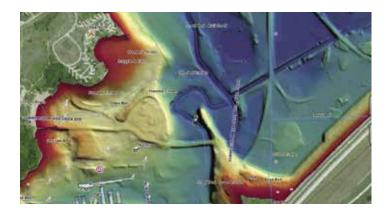


SHALLOW WATER SHADING

Shallow water shading for a user-defined depth gives a clear picture of shallow waters to avoid.

¹Auto Guidance is for planning purposes only and does not replace safe navigation operations

- 1



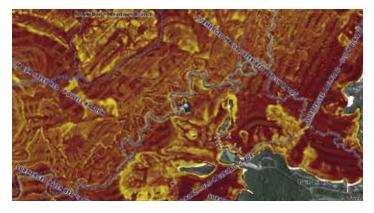
HIGH-RESOLUTION RELIEF SHADING

Highly detailed shading that combines color and shadow to provide an easy-to-interpret, clearer view of bottom structure than contour lines alone.

LAKEVÜ G3 ULTRA

FEATURING NAVIONICS DATA

Our premium inland map collection, divided into East and West regions, includes all the exceptional features of LakeVü g3, while adding extra mapping features.



SONAR IMAGERY

The sonar imagery feature reveals bottom hardness clearly and in color, highlighting both subtle and dramatic transition areas on select U.S. lakes.




HIGH-RESOLUTION SATELLITE IMAGERY

Highly detailed shading that combines color and shadow to provide an easy-to-interpret, clearer view of bottom structure than contour lines alone.



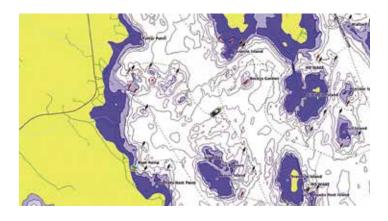
SURFACE PHOTOS

Get a better sense of your surroundings above the waterline with photos of docks, boat ramps, bridges, dams and more.



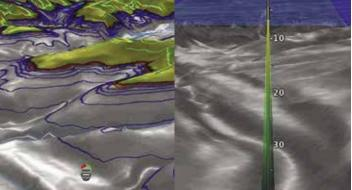
SIDE SCAN IMAGES

Check out submerged features such as fallen timber, fish attractors, wrecks and more.




DYNAMIC LAKE LEVEL

Adjust your maps to the lake's current water levels to see if spots are accessible or too shallow to explore.



BD VIEWS

MarinersEye and FishEye views provide 3D representations of the surrounding area above and below the waterline.





ACTIVECAPTAIN® APP

Give yourself the advantages of the ultimate connected boating experience by downloading the free all-in-one ActiveCaptain smart device app. It provides you with a powerful connection to your Garmin chartplotter, charts, maps and the community. Wherever you are, you can have convenient access to your cartography, activate chart subscriptions, purchase and update maps and charts, plan your trips and access the Garmin Quickdraw™ Contours Community.



SPECIAL ACTIVECAPTAIN FEATURES

Use the built-in OneChart™ feature on the ActiveCaptain app to access and wirelessly update your charts from your compatible mobile phone directly to your chartplotter.

Receive smart notifications, such as calls and texts, on your chartplotter display when paired with the app.

Download software updates and notifications from the app directly to your Garmin devices.

Connect to fellow boaters with the ActiveCaptain community for up-to-date feedback on marinas and other points of interest.

Make, save and transfer routes and waypoints between the app and chartplotter — with zero button presses¹.

Easily upload and download the latest Garmin Quickdraw™ Contours content from the community — with zero button presses¹.

View and control your chartplotter from your compatible smartphone or tablet using the built-in Garmin Helm $^{\mathsf{M}}$ app.

Use with the OnDeck™ remote connectivity system (sold separately) to track, monitor and control connected switches on your boat from virtually anywhere.

¹Zero button presses applies to GPSMAP® chartplotters



COMPARISON

CARTOGRAPHY SOLUTIONS FOR GARMIN CHARTPLOTTERS¹

With integrated Garmin and Navionics* content for offshore or inland waters, these all-in-one Garmin Navionics+ ™ and Garmin Navionics Vision+ ™ cartography products offer daily chart updates and improved routing capabilities in more places with Auto Guidance+ technology¹.

MARINE CARTOGRAPHY COMPATIBILITY

Featuring integrated coastal and inland content, the newest generation of Garmin Navionics+ and premium Garmin Navionics Vision+ cartography offers superior coverage, clarity and detail on your compatible Garmin chartplotter. If your current chartplotter or marine handheld is not compatible with the Garmin Navionics+ format, you can still enjoy our previous generation of BlueChart® g3 coastal charts and LakeVü g3 inland maps — until you're ready for a chartplotter upgrade.

GARMIN GARMIN **NAVIONICS** COMPARISON NAVIONICS+™ VISION+™ COASTAL CONTENT 42,000 lakes 42.000 lakes INLAND CONTENT DETAILED NAUTICAL CHARTS UP TO 1' CONTOURS DAILY UPDATES* Via ActiveCaptain App Via ActiveCaptain App AUTO GUIDANCE + TECHNOLOGY ACTIVECAPTAIN® APP SUPPORT ACTIVE CAPTAIN COMMUNITY **✓** DEPTH RANGE SHADING **✓ ✓** SHALLOW WATER SHADING DYNAMIC LAKE LEVEL RASTER CARTOGRAPHY Via ActiveCaptain App Via ActiveCaptain App HIGH-RESOLUTION RELIEF SHADING* Via ActiveCaptain App HIGH-RESOLUTION SATELLITE IMAGERY* Via ActiveCaptain App SONAR IMAGERY* Via ActiveCaptain App AERIAL PHOTOGRAPHY SIDE SCAN IMAGES 3D FISHEYE VIEW 3D MARINEREYE VIEW

ibscription feature ito Guidance is for planning purposes only and does not replace safe na

TE When you purchase a new Garmin Navionics+ or Garmin Navionics+ Usion+ cardgraphy product, a one-year subscription is included. The subscription includes access to daily chart update download of additional content such as raster cardgraphy and premium features (high-resolution relief shading, high-resolution astellite imagery and some imagery) where available. Charts of features of content such as raster cardgraphy and premium features (high-resolution relief shading, high-resolution astellite imagery and some imagery) where available. Charts of features downloaded during the subscription parties of grains and the subscription parties.

NAVIONICS* CARTOGRAPHY

NAVIONICS A GARMIN BRAND

INTEGRATED MAPPING FOR THE WIDEST RANGE OF CHARTPLOTTERS

It's all about knowing your way on the water — with cartography you can trust. That's why the boaters who trust and rely on the Navionics brand have made it the world's No. 1 marine mapping provider*. Seamlessly combining offshore and inland content, this all-in-one solution offers clear, reliable cartography for the widest range of chartplotter brands. Navionics+ and Platinum+ cartography is available on microSD™ cards for easy installation on your compatible marine device.

Start out from day one with up-to-date charts. An included one-year subscription provides access to daily updates, advanced features and so much more. Plus, all new coverage areas are aligned across standard and premium products, with combined coastal and lake content, making it easier to choose the right mapping solution for your needs.

The same detailed marine and lake charts are also available with the Navionics Boating app on your Apple® or Android™ mobile device. Simply download the app and purchase your charts of choice to access top-of-the-line maps right from your compatible phone.

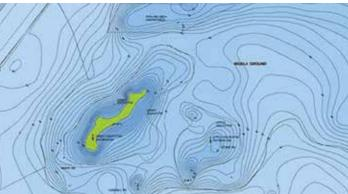
NAVIONICS+

For offshore or inland waters, this all-in-one solution offers detail-rich integrated mapping, 1' (0.5 meter) HD contours, advanced features¹ such as dock-to-dock route guidance technology² and access to daily updates via the Navionics Chart Installer software.



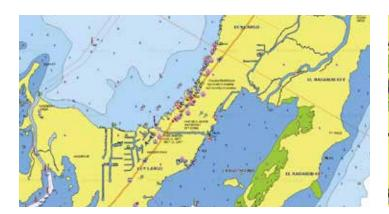
NAUTICAL CHART

Essential cartographic reference detail for cruising, sailing and fishing: port plans, safety depth contours, marine services and navigation aids.



SONARCHART™ HD RATHYMFTRY

For improved fishing and navigation, SonarChart HD bathymetry maps display up to 1' (0.5 meter) contours for a more detailed depiction of bottom structure.



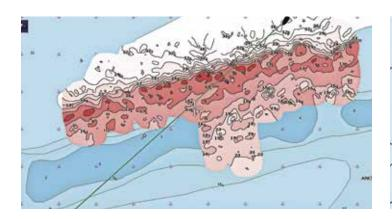
COMMUNITY EDITS

Download the Community Edits content layer to any Navionics card and view this valuable, local information, contributed by Navionics Boating app users, on your compatible chartplotter.



DOCK-TO-DOCK ROUTE GUIDANCE

Navionics advanced route guidance technology¹ uses your boat settings, along with chart data and frequently traveled routes, to calculate a suggested path to follow from dock to dock.



SONARCHART LIVE MAPPING FEATURE

Create your own maps on the fly. Watch new 1' (0.5 meter) HD bathymetry maps develop in real time as your boat moves along the water.



ADVANCED MAP OPTIONS

Change the way you view Navionics charts and focus on the details that matter most to you. Highlight shallow areas, adjust contour density or select a fishing range.

PLATINUM+™ CARTOGRAPHY

NAVIONICS A GARMIN BRAND

PLATINUM OVERLAYS AND FEATURES

Designed with the most demanding boaters and serious anglers in mind, all the marine content of Navionics+ is enhanced with additional viewing options that take your boating experience to the next level.

PLATINUM+

INTEGRATED COASTAL AND INLAND LAKES COVERAGE

A comprehensive, all-in-one map solution, Platinum+ cartography combines premium marine content on oceans, major rivers and seas with freshwater inland mapping for more than 42,000 lakes worldwide.



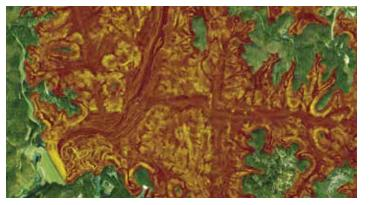
HIGH-RESOLUTION RELIEF SHADING

The Navionics relief shading feature brings bottom detail to life, from shallow flats to deep offshore canyons, in a vivid, colorful representation that helps boaters gain a better understanding of bottom topography.



SATELLITE IMAGERY WITH SONARCHART™ SHADING OVERLAY

Created from SonarChart 1' contour data, varying shades of blue reveal changes in depth such as channels and drop-offs to improve situational awareness and give clear, visual cues to fish-holding structure.



SONAR IMAGERY

To help find the best fishing spots, sonar imagery generated from proprietary multibeam surveys reveals bottom hardness and structural characteristics in contrasting color detail.



AERIAL PHOTOGRAPHY

Aerial and surface photography of ports, marinas, bridges, docks, boat ramps, dams and navigational landmarks offers superior situational awareness.



3D VIEW

Unique 3D views provide additional perspective, both above and below the water.



PLOTTER SYNC

Transfer routes and markers, update charts and more between your plotter card and mobile app — wirelessly. You can even activate or renew your cartography subscription and upload sonar logs.

- γ





NAVIONICS BOATING APP

NAVIONICS A GARMIN BRAND

For cruising, fishing, sailing, diving and all your other activities on the water, the Navionics Boating app brings detailed offshore marine and inland lake charts to your compatible mobile device so they're on hand wherever you go. As a companion to the chartplotter or on its own, the app delivers detailed chart content and useful functionality in a convenient and easy-to-use format.

In addition to all the great chart content, your one-year renewable subscription lets you access daily updates and powerful advanced features before, during and after your trip.



SPECIAL NAVIONICS BOATING APP FEATURES

Relief shading overlays use color and shadow to provide boat owners with a better understanding of bottom topography for improved fishing and diving.

Dock-to-dock route guidanc¹e helps you start your trip with a suggested route from point A to B, based on chart data and navigation aids.

The Connections feature keeps you in touch with your friends and fellow boaters. Share your live location and tracks, routes and markers.

Local edits from Boating app users and the Active Captain® Community are integrated within the app.

SonarChart™ Live mapping feature lets you create your own 1'/0.5 meter contour HD bathymetry maps in real time while navigating.

Access real-time weather data, daily and hourly forecasts, as well as wind, weather buoys, tides and currents overlaid on your map.

The Boating app is available as a separate purchase for Apple® and Android™ devices and offers a free trial before subscribing.



COMPARISON

CARTOGRAPHY SOLUTIONS FOR NAVIONICS-COMPATIBLE CHARTPLOTTERS¹

Featuring integrated offshore and inland mapping content, these all-in-one Navionics+ and Navionics Platinum+ cartography products offer daily chart updates and many useful features.

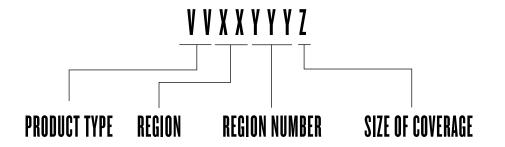
MARINE CARTOGRAPHY COMPATIBILITY

The all-in-one Navionics+ and Navionics Platinum+ cartography products are available on microSD™ cards for easy installation on your compatible marine device¹. These solutions offer detail-rich integrated mapping, 1¹ (0.5 meter) HD contours, advanced features such as dock-to-dock route guidance technology² and access to daily updates via the Navionics Chart Installer software.

COMPARISON	NAVIONICS+	PLATINUM+
COASTAL CONTENT	~	✓
INLAND CONTENT	42,000 lakes	42,000 lakes
DETAILED NAUTICAL CHARTS	~	~
SONARCHART™ HD BATHYMETRY	√	~
DAILY UPDATES	~	~
ROUTE GUIDANCE TECHNOLOGY	✓	~
PLOTTER SYNC	✓	✓
COMMUNITY EDITS	✓	✓
ADVANCED MAP OPTIONS	✓	✓
SONARCHART LIVE MAPPING	✓	✓
HIGH-RESOLUTION RELIEF SHADING		✓
SATELLITE IMAGERY WITH SONARCHART SHADING OVERLAY		~
SONARIMAGERY		~
AERIAL PHOTOGRAPHY		~
3D VIEW ²		✓

Navionics+ and Platinum+ cards are not compatible with Garmin chartplotters
For preprogrammed charts bought in store or online, the subscription needs to be activated. When the one-year subscription term expires, you can renew your subscription to continue accessing daily updates and premium features.

HOW TO READ YOUR PRODUCT ID CODE



PRODUCT TYPES (VV) INCLUDE :

NS = Garmin Navionics+

NV = Garmin Navionics Vision+

NA = Navionics+

NP = Navionics Platinum+

HX = BlueChart g3 V = BlueChart g3 Vision

L = LakeVü g3

LV = LakeVü g3 Ultra

REGION (XX) CODES INCLUDE:

AE = Asia, East (Japan, China, Indonesia, etc.)

AF = Africa

AW = Asia, West

CA = Canada

EU = Europe (including all Mediterranean Sea)

PC = Pacific Ocean (Australia, New Zealand, etc.)

SA = South America

US = United States, Canada and the Caribbean

SIZE OF COVERAGE (Z) CODES INCLUDE:

X = X-large


L = Large

R = Regular

S = Small

P = Petite

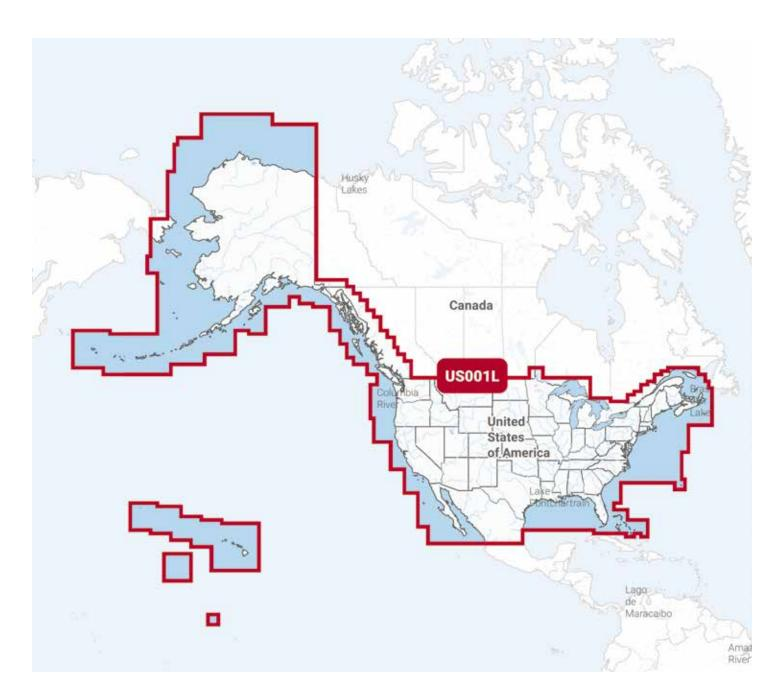
F = Fishing





AMERICAS

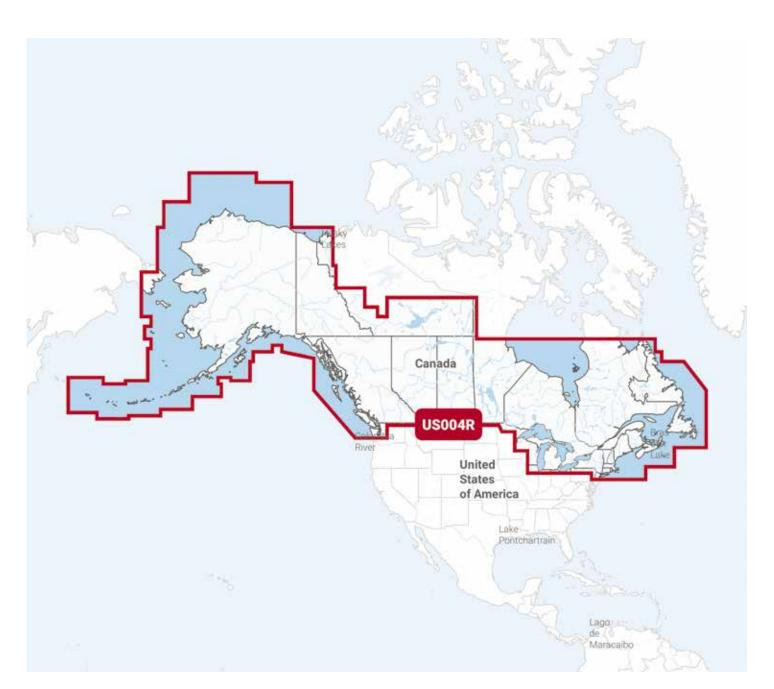
REGION CODE	DESCRIPTION	GARMIN NAVIONICS+	GARMIN NAVIONICS VISION+	NAVIONICS+	NAVIONICS PLATINUM+
US001L	U.S. & Coastal Canada	NSUS001L	-	NAUS001L	-
SA004L	Mexico, Caribbean to Brazil	NSSA004L	NVSA004L	NASA004L	NPSA004L
SA005L	Chile, Argentina & Easter Isl.	NSSA005L	NVSA005L	NASA005L	NPSA005L

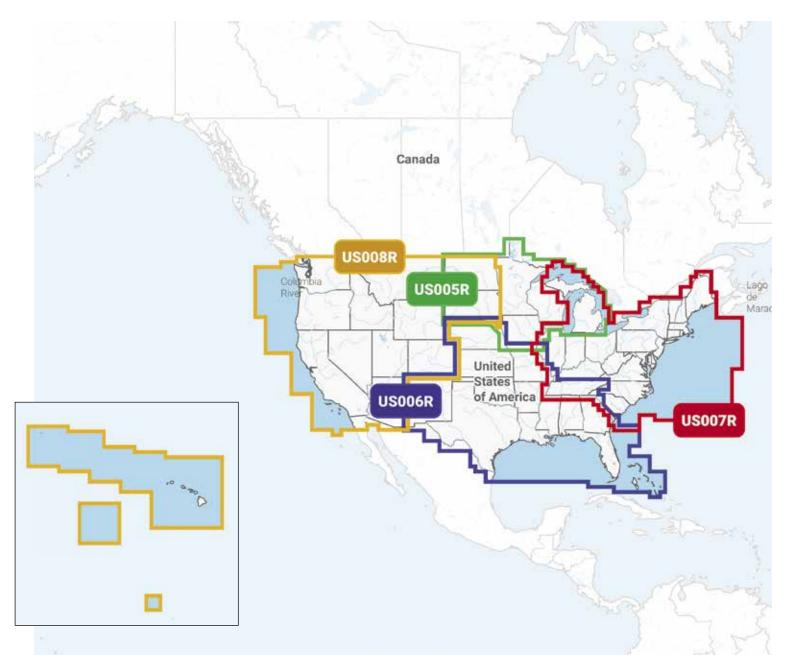




AMERICAS

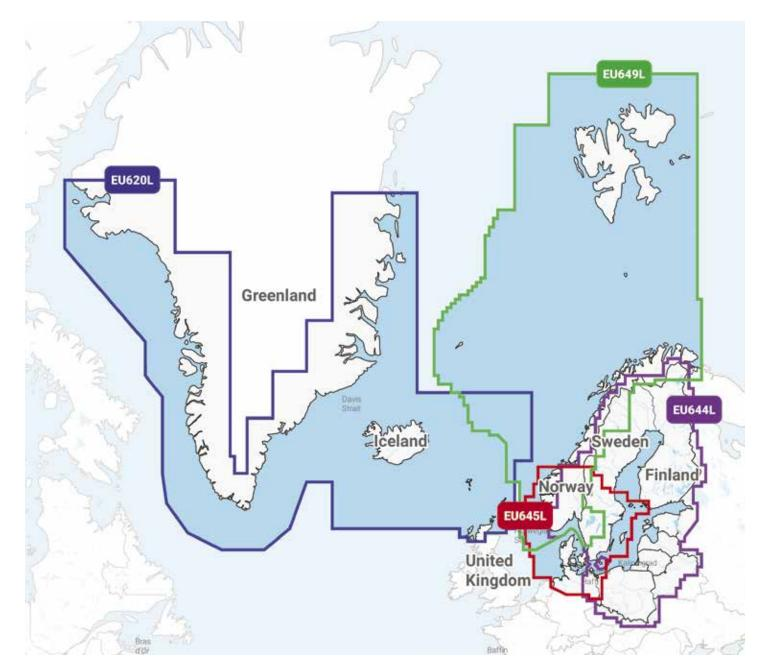
REGION CODE	DESCRIPTION	GARMIN NAVIONICS+	GARMIN NAVIONICS VISION+	NAVIONICS+	NAVIONICS PLATINUM+
US004R	Canada and Alaska	NSUS004R	NVUS004R	NAUS004R	NPUS004R
US005R	U.S. North	NSUS005R	NVUS005R	NAUS005R	NPUS005R
US006R	U.S. South	NSUS006R	NVUS006R	NAUS006R	NPUS006R
US007R	U.S. East	NSUS007R	NVUS007R	NAUS007R	NPUS007R
US008R	U.S. West	NSUS008R	NVUS008R	NAUS008R	NPUS008R





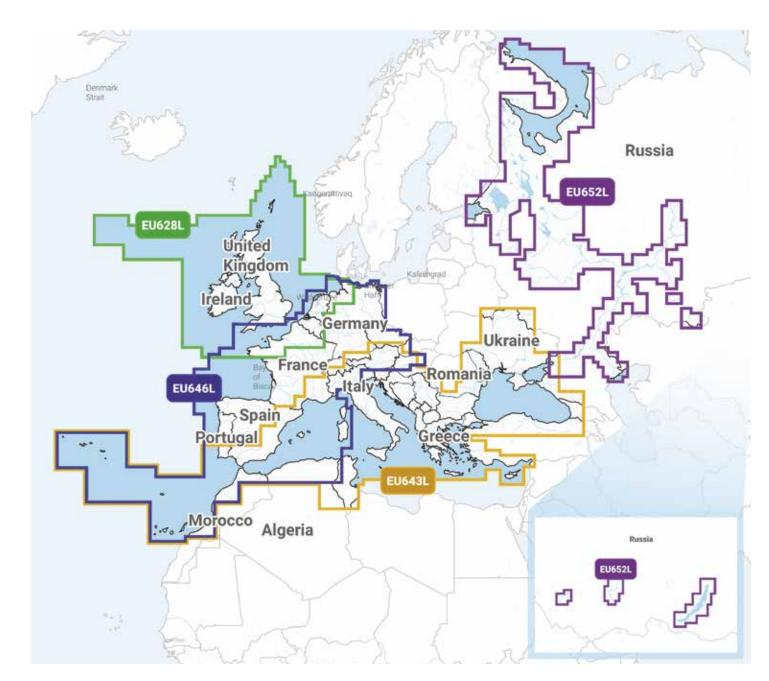
EUROPE

REGION CODE	DESCRIPTION	GARMIN NAVIONICS+	GARMIN NAVIONICS VISION+	NAVIONICS+	NAVIONICS PLATINUM+
EU620L	Greenland & Iceland	NSEU620L	NVEU620L	NAEU620L	NPEU620L
EU644L	Baltic Sea	NSEU644L	NVEU644L	NAEU644L	NPEU644L
EU645L	Skagerrak & Kattegat	NSEU645L	NVEU645L	NAEU645L	NPEU645L
EU649L	Norway	NSEU649L	NVEU649L	NAEU649L	NPEU649L



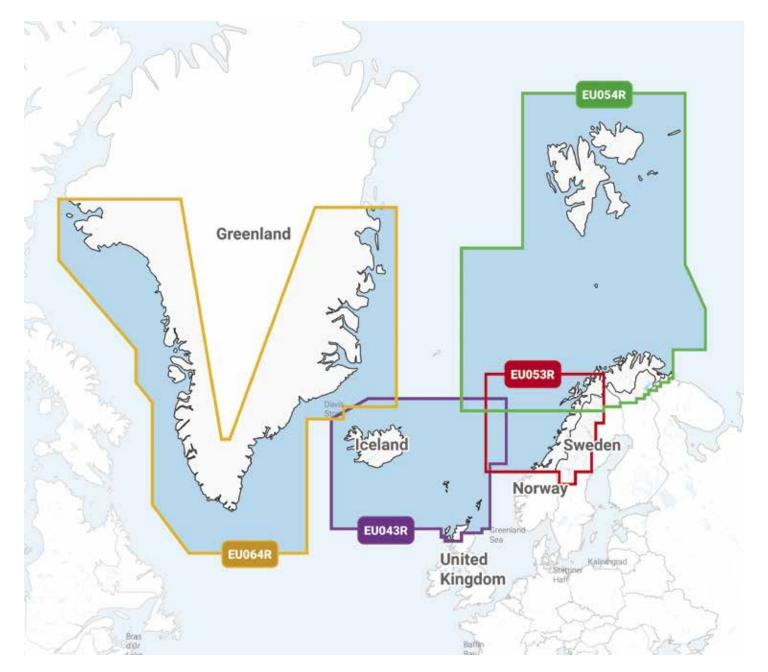
EUROPE

REGION CODE	DESCRIPTION	GARMIN NAVIONICS+	GARMIN NAVIONICS VISION+	NAVIONICS+	NAVIONICS PLATINUM+
EU628L	U.K., Ireland & Holland	NSEU628L	NVEU628L	NAEU628L	NPEU628L
EU643L	Mediterranean & Black Sea	NSEU643L	NVEU643L	NAEU643L	NPEU643L
EU646L	Europe, Central & West	NSEU646L	NVEU646L	NAEU646L	NPEU646L
EU652L	Russia, West	NSEU652L	NVEU652L	NAEU652L	NPEU652L



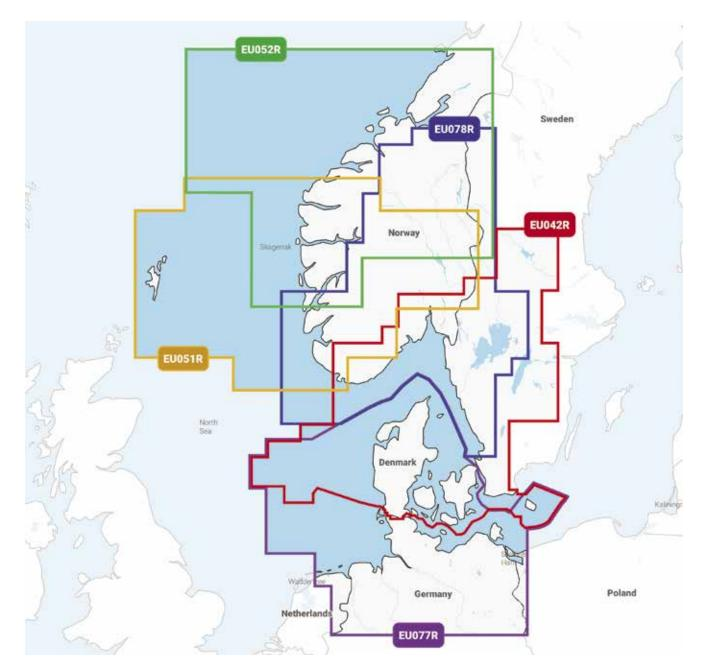
EUROPE - NORDICS

REGION CODE	DESCRIPTION	GARMIN NAVIONICS+	GARMIN NAVIONICS VISION+	NAVIONICS+	NAVIONICS PLATINUM+
EU043R	Iceland to Orkney	NSEU043R	NVEU043R	NAEU043R	NPEU043R
EU053R	Norway, Trondheim to Tromso	NSEU053R	NVEU053R	NAEU053R	NPEU053R
EU054R	Norway, Vestfjorden to Svalbard	NSEU054R	NVEU054R	NAEU054R	NPEU054R
EU064R	Greenland	NSEU064R	NVEU064R	NAEU064R	NPEU064R



EUROPE - NORDICS

REGION CODE	DESCRIPTION	GARMIN NAVIONICS+	GARMIN NAVIONICS VISION+	NAVIONICS+	NAVIONICS PLATINUM+
EU042R	Oslo to Trelleborg	NSEU042R	NVEU042R	NAEU042R	NPEU042R
EU051R	Norway, Lista to Sognefjord	NSEU051R	NVEU051R	NAEU051R	NPEU051R
EU052R	Norway, Sognefjord - Svefjorden	NSEU052R	NVEU052R	NAEU052R	NPEU052R
EU077R	Denmark & Germany, North	NSEU077R	NVEU077R	NAEU077R	NPEU077R
EU078R	Oslo, Skagerrak & Haugesund	NSEU078R	NVEU078R	NAEU078R	NPEU078R



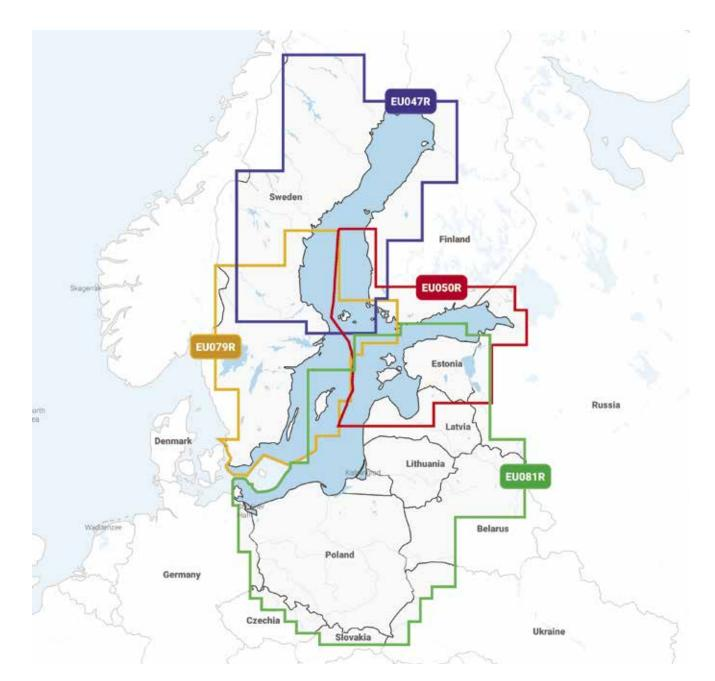
4)

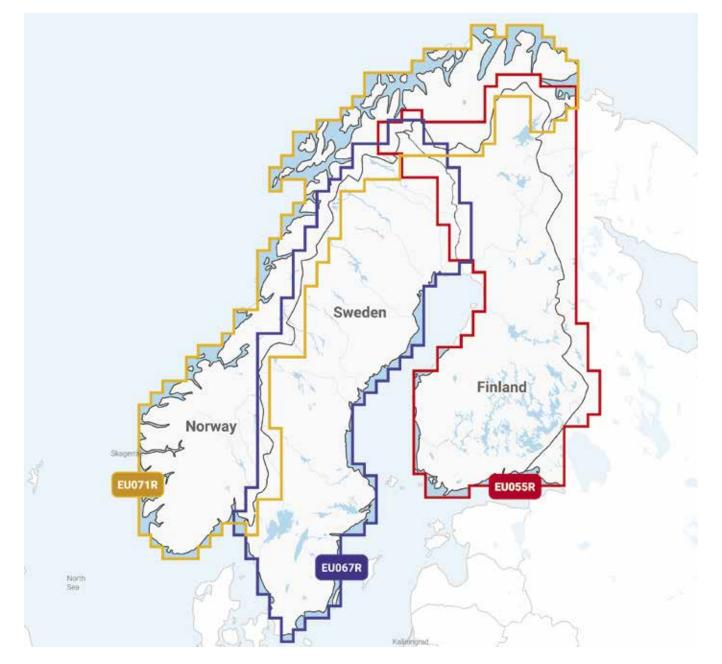
EUROPE - NORDICS

REGION CODE	DESCRIPTION	GARMIN NAVIONICS+	GARMIN NAVIONICS VISION+	NAVIONICS+	NAVIONICS PLATINUM+
EU047R	Gulf of Bothnia	NSEU047R	NVEU047R	NAEU047R	NPEU047R
EU050R	Gulf of Finland & Riga	NSEU050R	NVEU050R	NAEU050R	NPEU050R
EU079R	Sweden, Southeast	NSEU079R	NVEU079R	NAEU079R	NPEU079R
EU081R	Baltic Sea, East Coast	NSEU081R	NVEU081R	NAEU081R	NPEU081R

EUROPE - NORDICS

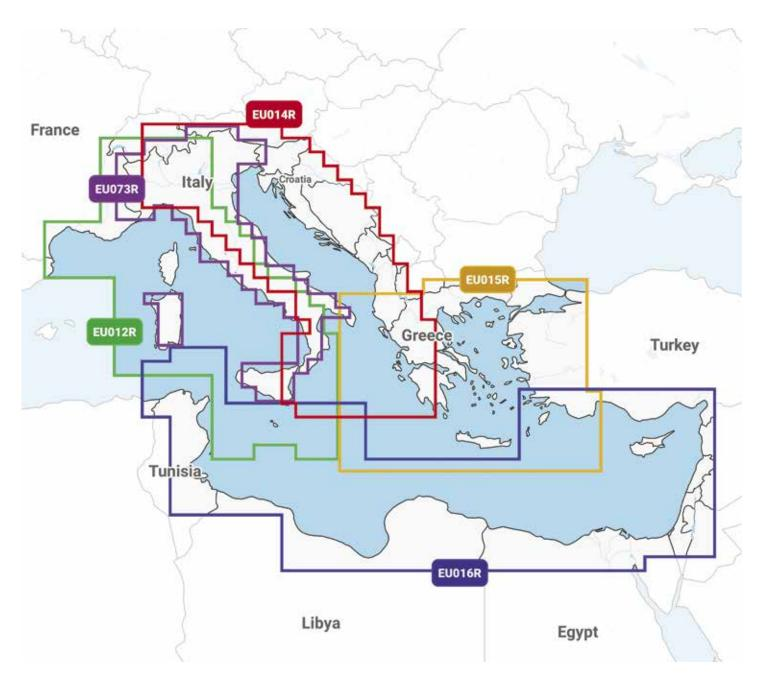
REGION CODE	DESCRIPTION	GARMIN NAVIONICS+	GARMIN NAVIONICS VISION+	NAVIONICS+	NAVIONICS PLATINUM+
EU055R	Finland, Lakes & Rivers	NSEU055R	NVEU055R	NAEU055R	NPEU055R
EU067R	Sweden, Lakes & Rivers	NSEU067R	NVEU067R	NAEU067R	NPEU067R
EU071R	Norway, Lakes & Rivers	NSEU071R	NVEU071R	NAEU071R	NPEU071R





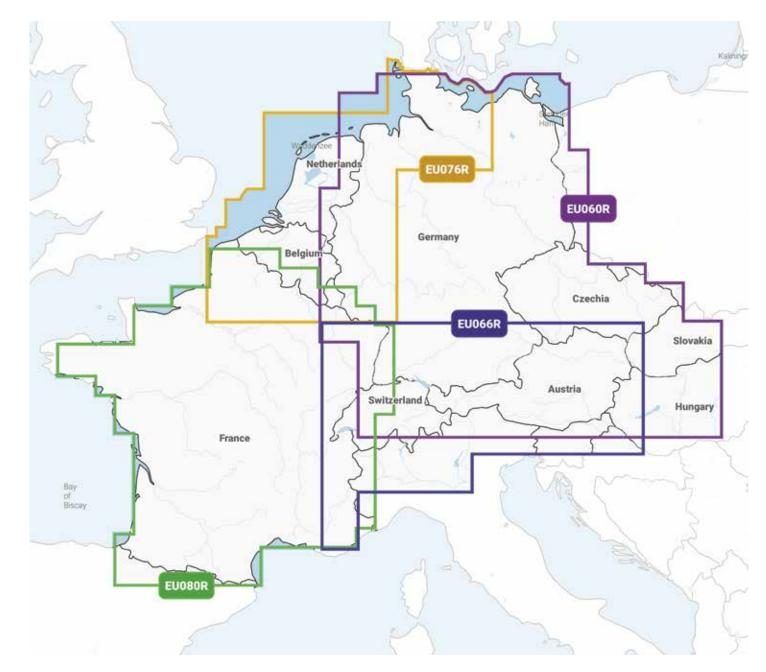
EUROPE - SOUTHERN EUROPE

REGION CODE	DESCRIPTION	GARMIN NAVIONICS+	GARMIN NAVIONICS VISION+	NAVIONICS+	NAVIONICS PLATINUM+
EU012R	Mediterranean Sea, Cen. & West	NSEU012R	NVEU012R	NAEU012R	NPEU012R
EU014R	Italy, Adriatic Sea	NSEU014R	NVEU014R	NAEU014R	NPEU014R
EU015R	Aegean Sea, Sea of Marmara	NSEU015R	NVEU015R	NAEU015R	NPEU015R
EU016R	Mediterranean Sea, Southeast	NSEU016R	NVEU016R	NAEU016R	NPEU016R
EU073R	Italy, Lakes & Rivers	NSEU073R	NVEU072R	NAEU073R	NPEU073R



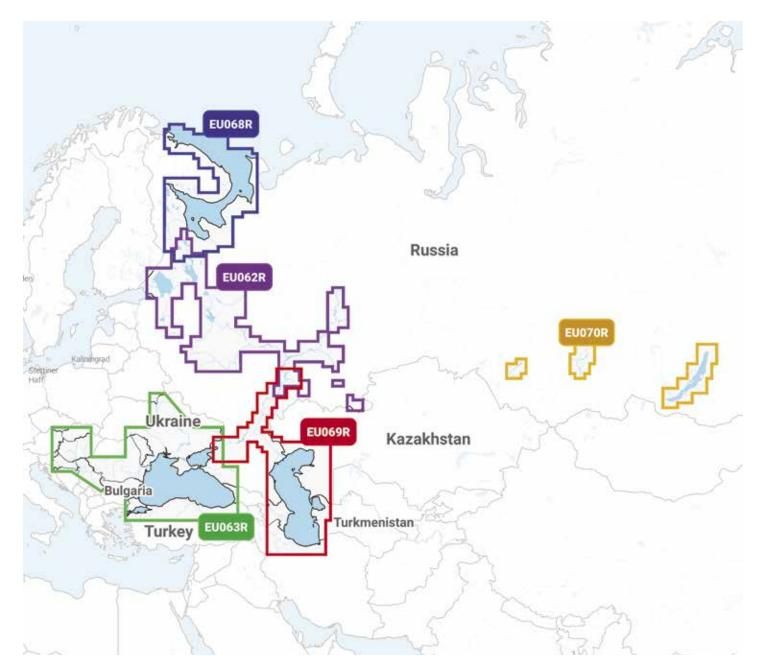
EUROPE - CENTRAL EUROPE

REGION CODE	DESCRIPTION	GARMIN NAVIONICS+	GARMIN NAVIONICS VISION+	NAVIONICS+	NAVIONICS PLATINUM+
EU060R	Germany, Lakes & Rivers	NSEU060R	NVEU060R	NAEU060R	NPEU060R
EU066R	Alpine, Lakes & Rivers	NSEU066R	NVEU066R	NAEU066R	NPEU066R
EU076R	Benelux & Germany, West	NSEU076R	NVEU076R	NAEU076R	NPEU076R
EU080R	France, Lakes & Rivers	NSEU080R	NVEU080R	NAEU080R	NPEU080R



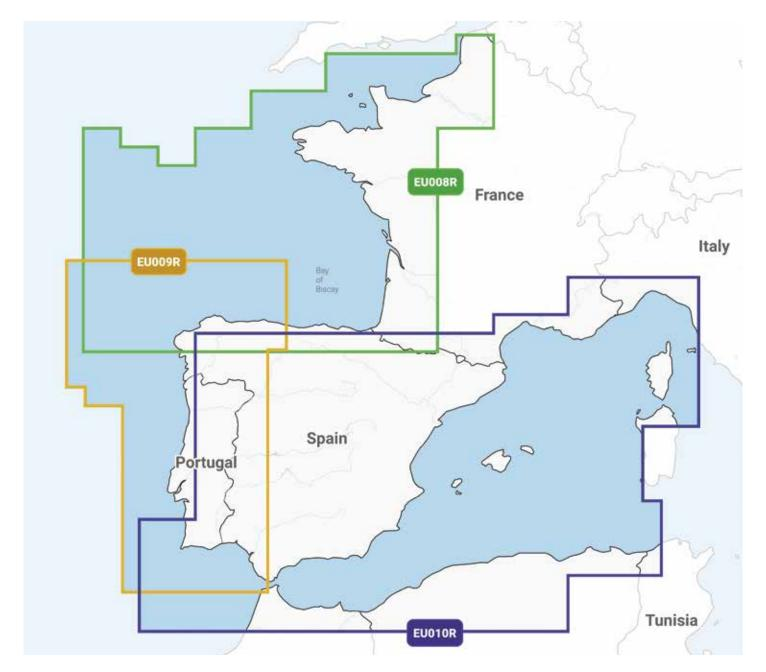
EUROPE - EASTERN EUROPE

REGION CODE	DESCRIPTION	GARMIN NAVIONICS+	GARMIN NAVIONICS VISION+	NAVIONICS+	NAVIONICS PLATINUM+
EU062R	Russia, Upper & Central Volga	NSEU062R	NVEU062R	NAEU062R	NPEU062R
EU063R	Black Sea & Azov Sea	NSEU063R	NVEU063R	NAEU063R	NPEU063R
EU068R	Russia, White Sea	NSEU068R	NVEU068R	NAEU068R	NPEU068R
EU069R	Caspian Sea & Lower Volga River	NSEU069R	NVEU069R	NAEU069R	NPEU069R
EU070R	Russia, Lakes & Rivers	NSEU070R	NVEU070R	NAEU070R	NPEU070R



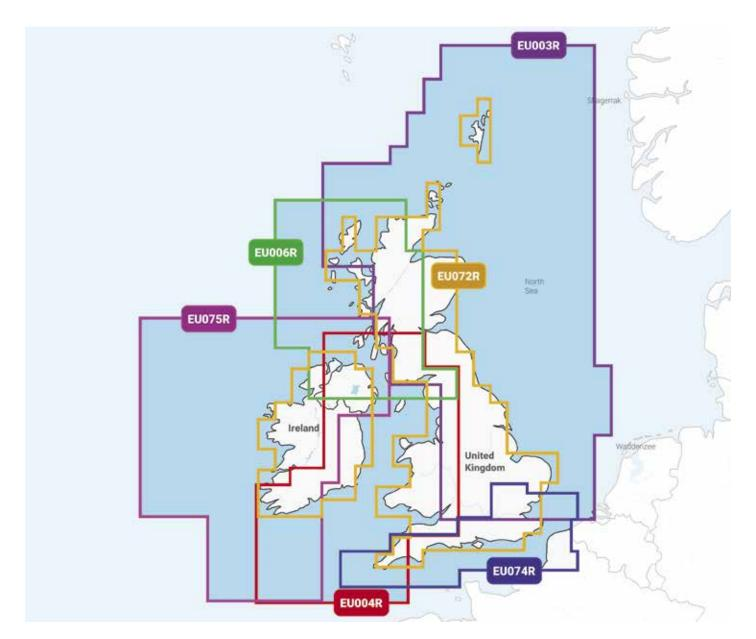
EUROPE - WESTERN EUROPE

REGION CODE	DESCRIPTION	GARMIN NAVIONICS+	GARMIN NAVIONICS VISION+	NAVIONICS+	NAVIONICS PLATINUM+
EU008R	Bay of Biscay	NSEU008R	NVEU008R	NAEU008R	NPEU008R
EU009R	Portugal & Spain, Northwest	NSEU009R	NVEU009R	NAEU009R	NPEU009R
EU010R	Spain, Mediterranean Coast	NSEU010R	NVEU010R	NAEU010R	NPEU010R



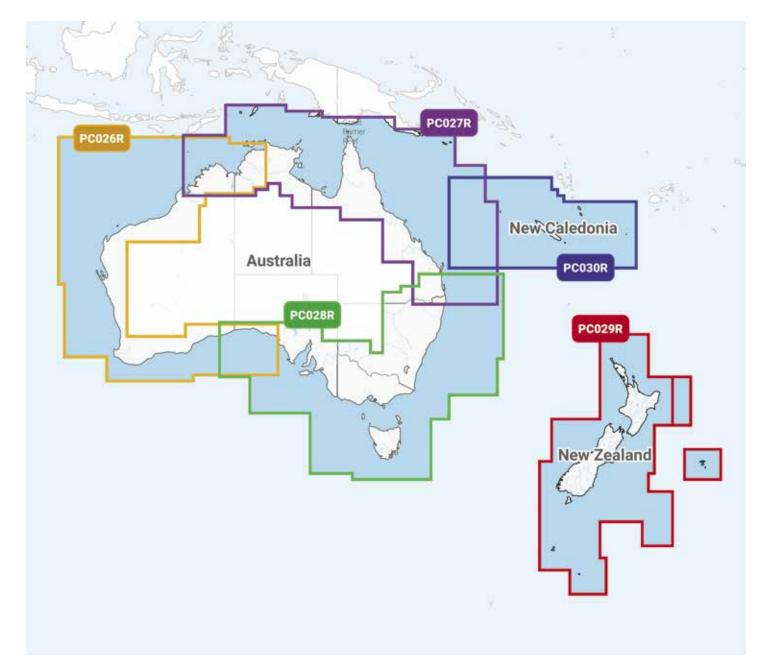
UK, IRELAND, AND ENGLISH CHANNEL

REGION CODE	DESCRIPTION	GARMIN NAVIONICS+	GARMIN NAVIONICS VISION+	NAVIONICS+	NAVIONICS PLATINUM+
EU003R	Great Britain, Northeast Coast	NSEU003R	NVEU003R	NAEU003R	NPEU003R
EU004R	Irish Sea	NSEU004R	NVEU004R	NAEU004R	NPEU004R
EU006R	Scotland, West Coast	NSEU006R	NVEU006R	NAEU006R	NPEU006R
EU072R	U.K. & Ireland Lakes & Rivers	NSEU072R	NVEU072R	NAEU072R	NPEU072R
EU074R	England, South Coast	NSEU074R	NVEU074R	NAEU074R	NPEU074R
EU075R	Ireland, West Coast	NSEU075R	NVEU075R	NAEU075R	NPEU075R



AUSTRALIA AND NEW ZEALAND

REGION CODE	DESCRIPTION	GARMIN NAVIONICS+	GARMIN NAVIONICS VISION+	NAVIONICS+	NAVIONICS PLATINUM+
PC026R	Australia, West	NSPC026R	NVPC026R	NAPC026R	NPPC026R
PC027R	Australia, Northeast	NSPC027R	NVPC027R	NAPC027R	NPPC027R
PC028R	Australia, Southeast	NSPC028R	NVPC028R	NAPC028R	NPPC028R
PC029R	New Zealand	NSPC029R	NVPC029R	NAPC029R	NPPC029R
PC030R	New Caledonia	NSPC030R	NVPC030R	NAPC030R	NPPC030R



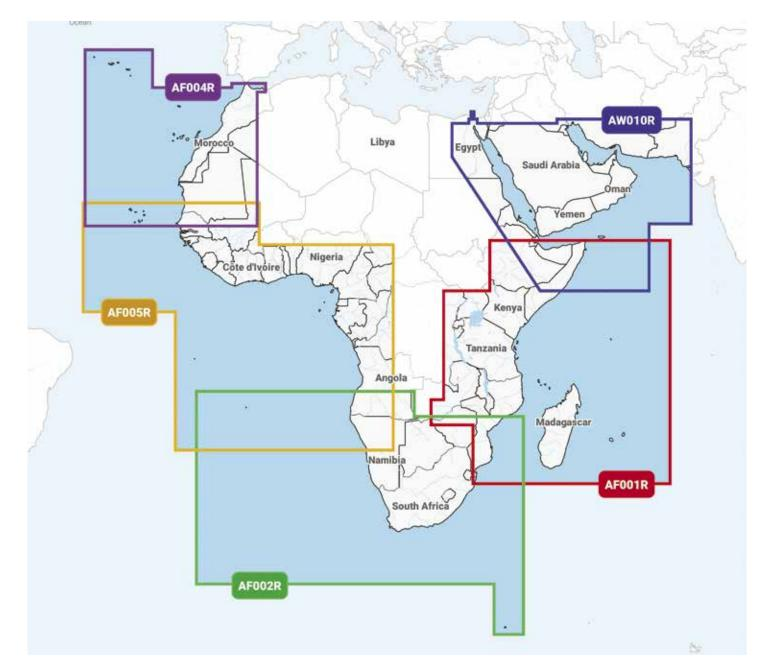
AFRICA

GARMIN **NAVIONICS NAVIONICS** GARMIN **REGION CODE** DESCRIPTION **NAVIONICS+** VISION+ **NAVIONICS+** PLATINUM+ NSAF630L NVAF630L NAAF630L NPAF630L AF630L Africa & Middle East

Morocco Libya Egypt Saudi Arabia *** Yemen Nigeria Côte d'Ivoire Kenya AF630L Tanzania Angola Madagascar . Namibia South Africa

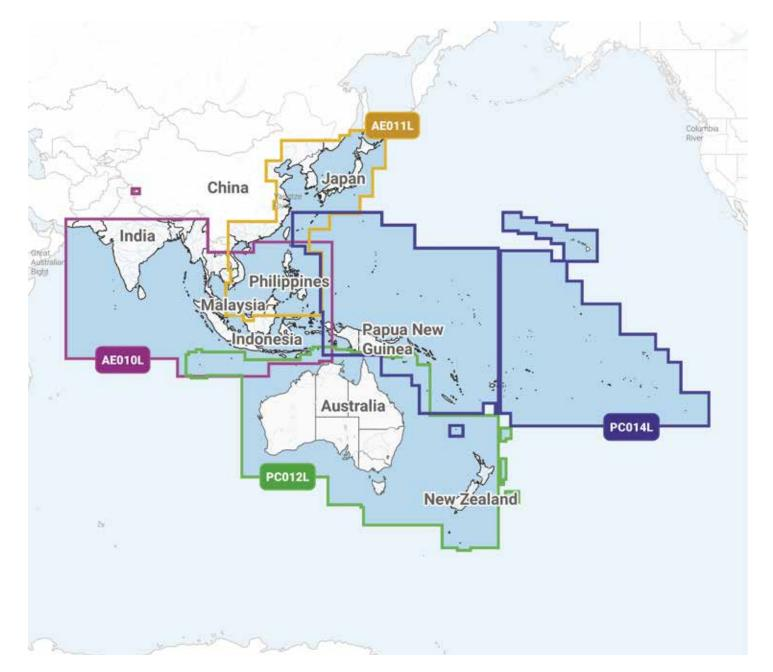
AFRICA AND MIDDLE EAST

REGION CODE	DESCRIPTION	GARMIN NAVIONICS+	GARMIN NAVIONICS VISION+	NAVIONICS+	NAVIONICS PLATINUM+
AF001R	Africa, East	NSAF001R	NVAF001R	NAAF001R	NPAF001R
AF002R	Africa, South	NSAF002R	NVAF002R	NAAF002R	NPAF002R
AF004R	Africa, Northwest	NSAF004R	NVAF004R	NAAF004R	NPAF004R
AF005R	Africa, West	NSAF005R	NVAF005R	NAAF005R	NPAF005R
AW010R	The Gulf & Red Sea	NSAW010R	NVAW010R	NAAW010R	NPAW010R



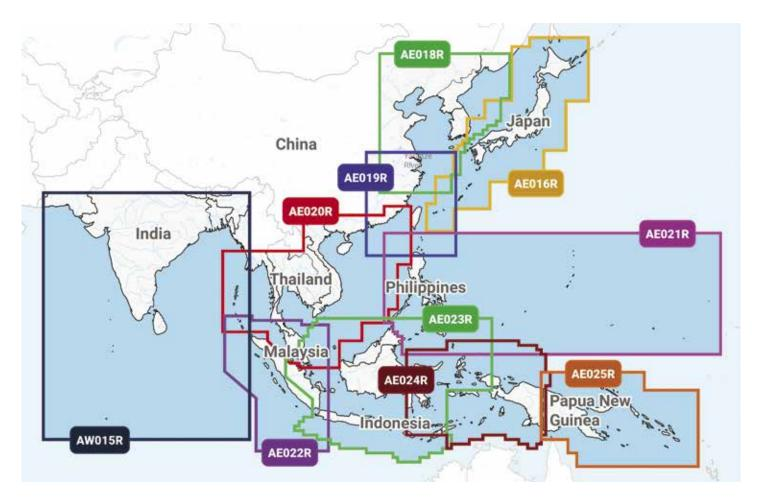
ASIA AND PACIFIC

REGION CODE	DESCRIPTION	GARMIN NAVIONICS+	GARMIN NAVIONICS VISION+	NAVIONICS+	NAVIONICS PLATINUM+
AE010L	Indian Ocean & South China Sea	NSAE010L	NVAE010L	NAAE010L	NPAE010L
AE011L	China Sea & Japan	NSAE011L	NVAE011L	NAAE011L	NPAE011L
PC012L	Australia & New Zealand	NSPC012L	NVPC012L	NAPC012L	NPPC012L
PC014L	Pacific Islands	NSPC014L	NVPC014L	NAPC014L	NPPC013L



ASIA AND PACIFIC | ASIA EAST

REGION CODE	DESCRIPTION	GARMIN NAVIONICS+	GARMIN NAVIONICS VISION+	NAVIONICS+	NAVIONICS PLATINUM+
AE015R	Indian Subcontinent	NSAE015R	NVAE015R	NAAE015R	NPAE015R
AE016R	Japan	NSAE016R	NVAE016R	NAAE016R	NPAE016R
AE018R	Yellow Sea	NSAE018R	NVAE018R	NAAE018R	NPAE018R
AE019R	Taiwan	NSAE019R	NVAE019R	NAAE019R	NPAE019R
AE020R	South China & Andaman Seas	NSAE020R	NVAE020R	NAAE020R	NPAE020R
AE021R	Philippines	NSAE021R	NVAE021R	NAAE021R	NPAE021R
AE022R	Sumatra	NSAE022R	NVAE022R	NAAE022R	NPAE022R
AE023R	Java & Borneo	NSAE023R	NVAE023R	NAAE023R	NPAE023R
AE024R	Central W. Papua & E. Sulawesi	NSAE024R	NVAE024R	NAAE024R	NPAE024R
AE025R	Papua New Guinea & Solomon Isl.	NSAE025R	NVAE025R	NAAE025R	NPAE025R







GARMIN NAVIONICS VISION+



NAVIONICS+

NAVIONICS PLATINUM+

REGION	DESCRIPTION	ID CODE	PART NUMBER	MSRP	ID CODE	PART NUMBER	MSRP	REGION	DESCRIPTION	ID CODE	PART NUMBER	MSRP	ID CODE	PART NUMBER	MSRP
REGION	DESCRIPTION	ID CODE	NOWIDER	WISKF	ID CODE	NOWIDER	WISKF	REGION	DESCRIPTION	ID CODE	NOWIDER	WISKF	ID CODE	NONDLK	MORE
AE010L	Indian Ocean & South China Sea	NSAE010L	010-C1213-20	\$199.99	NVAE010L	010-C1213-00	\$399.99	AE010L	Indian Ocean & South China Sea	NAAE010L	010-C1293-30	\$199.99	NPAE010L	010-C1293-40	\$399.99
AE011L	China Sea & Japan	NSAE011L	010-C1214-20	\$199.99	NVAE011L	010-C1214-00	\$399.99	AE011L	China Sea & Japan	NAAE011L	010-C1294-30	\$199.99	NPAE011L	010-C1294-40	\$399.99
AE016R	Japan	NSAE016R	010-C1215-20	\$149.99	NVAE016R	010-C1215-00	\$199.99	AE016R	Japan	NAAE016R	010-C1295-30	\$149.99	NPAE016R	010-C1295-40	\$199.99
AE018R	Yellow Sea	NSAE018R	010-C1216-20	\$149.99	NVAE018R	010-C1216-00	\$199.99	AE018R	Yellow Sea	NAAE018R	010-C1296-30	\$149.99	NPAE018R	010-C1296-40	\$199.99
AE019R	Taiwan	NSAE019R	010-C1217-20	\$149.99	NVAE019R	010-C1217-00	\$199.99	AE019R	Taiwan	NAAE019R	010-C1297-30	\$149.99	NPAE019R	010-C1297-40	\$199.99
AE020R	South China & Andaman Seas	NSAE020R	010-C1218-20	\$149.99	NVAE020R	010-C1218-00	\$199.99	AE020R	South China & Andaman Seas	NAAE020R	010-C1298-30	\$149.99	NPAE020R	010-C1298-40	\$199.99
AE021R	Philippines	NSAE021R	010-C1219-20	\$149.99	NVAE021R	010-C1219-00	\$199.99	AE021R	Philippines	NAAE021R	010-C1299-30	\$149.99	NPAE021R	010-C1299-40	\$199.99
AE022R	Sumatra	NSAE022R	010-C1220-20	\$149.99	NVAE022R	010-C1220-00	\$199.99	AE022R	Sumatra	NAAE022R	010-C1300-30	\$149.99	NPAE022R	010-C1300-40	\$199.99
AE023R	Java & Borneo	NSAE023R	010-C1221-20	\$149.99	NVAE023R	010-C1221-00	\$199.99	AE023R	Java & Borneo	NAAE023R	010-C1301-30	\$149.99	NPAE023R	010-C1301-40	\$199.99
AE024R	Central W. Papua & E. Sulawesi	NSAE024R	010-C1222-20	\$149.99	NVAE024R	010-C1222-00	\$199.99	AE024R	Central W. Papua & E. Sulawesi	NAAE024R	010-C1302-30	\$149.99	NPAE024R	010-C1302-40	\$199.99
AE025R	Papua New Guinea & Solomon Isl.	NSAE025R	010-C1223-20	\$149.99	NVAE025R	010-C1223-00	\$199.99	AE025R	Papua New Guinea & Solomon Isl.	NAAE025R	010-C1372-30	\$149.99	NPAE025R	010-C1372-40	\$199.99
AF001R	Africa, East	NSAF001R	010-C1224-20	\$159.99	NVAF001R	010-C1224-00	\$249.99	AF001R	Africa, East	NAAF001R	010-C1303-30	\$159.99	NPAF001R	010-C1303-40	\$249.99
AF002R	Africa, South	NSAF002R	010-C1225-20	\$159.99	NVAF002R	010-C1225-00	\$249.99	AF002R	Africa, South	NAAF002R	010-C1304-30	\$159.99	NPAF002R	010-C1304-40	\$249.99
AF004R	Africa, Northwest	NSAF004R	010-C1227-20	\$159.99	NVAF004R	010-C1227-00	\$249.99	AF004R	Africa, Northwest	NAAF004R	010-C1306-30	\$159.99	NPAF004R	010-C1306-40	\$249.99
AF005R	Africa, West	NSAF005R	010-C1226-20	\$159.99	NVAF005R	010-C1226-00	\$249.99	AF005R	Africa, West	NAAF005R	010-C1305-30	\$159.99	NPAF005R	010-C1305-40	\$249.99
AF630L	Africa & Middle East	NSAF630L	010-C1228-20	\$249.99	NVAF630L	010-C1228-00	\$349.99	AF630L	Africa & Middle East	NAAF630L	010-C1307-30	\$249.99	NPAF630L	010-C1307-40	\$349.99
AW010R	The Gulf & Red Sea	NSAW010R	010-C1229-20	\$159.99	NVAW010R	010-C1229-00	\$249.99	AW010R	The Gulf & Red Sea	NAAW010R	010-C1308-30	\$159.99	NPAW010R	010-C1308-40	\$249.99
AW015R	Indian Subcontinent	NSAW015R	010-C1230-20	\$159.99	NVAW015R	010-C1230-00	\$249.99	AW015R	Indian Subcontinent	NAAW015R	010-C1309-30	\$159.99	NPAW015R	010-C1309-40	\$249.99
EU003R	Great Britain, Northeast Coast	NSEU003R	010-C1231-20	\$159.99	NVEU003R	010-C1231-00	\$249.99	EU003R	Great Britain, Northeast Coast	NAEU003R	010-C1310-30	\$159.99	NPEU003R	010-C1310-40	\$249.99
EU004R	Irish Sea	NSEU004R	010-C1232-20	\$159.99	NVEU004R	010-C1232-00	\$249.99	EU004R	Irish Sea	NAEU004R	010-C1311-30	\$159.99	NPEU004R	010-C1311-40	\$249.99
EU006R	Scotland, West Coast	NSEU006R	010-C1234-20	\$159.99	NVEU006R	010-C1234-00	\$249.99	EU006R	Scotland, West Coast	NAEU006R	010-C1313-30	\$159.99	NPEU006R	010-C1313-40	\$249.99
EU008R	Bay of Biscay	NSEU008R	010-C1235-20	\$159.99	NVEU008R	010-C1235-00	\$249.99	EU008R	Bay of Biscay	NAEU008R	010-C1314-30	\$159.99	NPEU008R	010-C1314-40	\$249.99
EU009R	Portugal & Spain, Northwest	NSEU009R	010-C1236-20	\$159.99	NVEU009R	010-C1236-00	\$249.99	EU009R	Portugal & Spain, Northwest	NAEU009R	010-C1315-30	\$159.99	NPEU009R	010-C1315-40	\$249.99
EU010R	Spain, Mediterranean Coast	NSEU010R	010-C1237-20	\$159.99	NVEU010R	010-C1237-00	\$249.99	EU010R	Spain, Mediterranean Coast	NAEU010R	010-C1316-30	\$159.99	NPEU010R	010-C1316-40	\$249.99



GARMIN NAVIONICS VISION+



NAVIONICS+

NAVIONICS PLATINUM+

			PART			PART					PART			PART	
REGION	DESCRIPTION	ID CODE	NUMBER	MSRP	ID CODE	NUMBER	MSRP	REGION	DESCRIPTION	ID CODE	NUMBER	MSRP	ID CODE	NUMBER	MSRP
EU012R	Mediterranean Sea, Cen. & West	NSEU012R	010-C1238-20	\$159.99	NVEU012R	010-C1238-00	\$249.99	EU012R	Mediterranean Sea, Cen. & West	NAEU012R	010-C1317-30	\$159.99	NPEU012R	010-C1317-40	\$249.99
EU014R	Italy, Adriatic Sea	NSEU014R	010-C1239-20	\$159.99	NVEU014R	010-C1239-00	\$249.99	EU014R	Italy, Adriatic Sea	NAEU014R	010-C1318-30	\$159.99	NPEU014R	010-C1318-40	\$249.99
EU015R	Aegean Sea, Sea of Marmara	NSEU015R	010-C1240-20	\$159.99	NVEU015R	010-C1240-00	\$249.99	EU015R	Aegean Sea, Sea of Marmara	NAEU015R	010-C1319-30	\$159.99	NPEU015R	010-C1319-40	\$249.99
EU016R	Mediterranean Sea, Southeast	NSEU016R	010-C1241-20	\$159.99	NVEU016R	010-C1241-00	\$249.99	EU016R	Mediterranean Sea, Southeast	NAEU016R	010-C1320-30	\$159.99	NPEU016R	010-C1320-40	\$249.99
EU042R	Oslo to Trelleborg	NSEU042R	010-C1245-20	\$159.99	NVEU042R	010-C1245-00	\$249.99	EU042R	Oslo to Trelleborg	NAEU042R	010-C1324-30	\$159.99	NPEU042R	010-C1324-40	\$249.99
EU043R	Iceland to Orkney	NSEU043R	010-C1246-20	\$159.99	NVEU043R	010-C1246-00	\$249.99	EU043R	Iceland to Orkney	NAEU043R	010-C1325-30	\$159.99	NPEU043R	010-C1325-40	\$249.99
EU047R	Gulf of Bothnia	NSEU047R	010-C1248-20	\$159.99	NVEU047R	010-C1248-00	\$249.99	EU047R	Gulf of Bothnia	NAEU047R	010-C1327-30	\$159.99	NPEU047R	010-C1327-40	\$249.99
EU050R	Gulf of Finland & Riga	NSEU050R	010-C1249-20	\$159.99	NVEU050R	010-C1249-00	\$249.99	EU050R	Gulf of Finland & Riga	NAEU050R	010-C1328-30	\$159.99	NPEU050R	010-C1328-40	\$249.99
EU051R	Norway, Lista to Sognefjord	NSEU051R	010-C1250-20	\$159.99	NVEU051R	010-C1250-00	\$249.99	EU051R	Norway, Lista to Sognefjord	NAEU051R	010-C1329-30	\$159.99	NPEU051R	010-C1329-40	\$249.99
EU052R	Norway, Sognefjord - Svefjorden	NSEU052R	010-C1251-20	\$159.99	NVEU052R	010-C1251-00	\$249.99	EU052R	Norway, Sognefjord - Svefjorden	NAEU052R	010-C1330-30	\$159.99	NPEU052R	010-C1330-40	\$249.99
EU053R	Norway, Trondheim to Tromso	NSEU053R	010-C1252-20	\$159.99	NVEU053R	010-C1252-00	\$249.99	EU053R	Norway, Trondheim to Tromso	NAEU053R	010-C1331-30	\$159.99	NPEU053R	010-C1331-40	\$249.99
EU054R	Norway, Vestfjorden to Svalbard	NSEU054R	010-C1253-20	\$159.99	NVEU054R	010-C1253-00	\$249.99	EU054R	Norway, Vestfjorden to Svalbard	NAEU054R	010-C1332-30	\$159.99	NPEU054R	010-C1332-40	\$249.99
EU055R	Finland, Lakes & Rivers	NSEU055R	010-C1254-20	\$159.99	NVEU055R	010-C1254-00	\$249.99	EU055R	Finland, Lakes & Rivers	NAEU055R	010-C1333-30	\$159.99	NPEU055R	010-C1333-40	\$249.99
EU060R	Germany, Lakes & Rivers	NSEU060R	010-C1255-20	\$159.99	NVEU060R	010-C1255-00	\$249.99	EU060R	Germany, Lakes & Rivers	NAEU060R	010-C1334-30	\$159.99	NPEU060R	010-C1334-40	\$249.99
EU062R	Russia, Upper & Central Volga	NSEU062R	010-C1257-20	\$159.99	NVEU062R	010-C1257-00	\$249.99	EU062R	Russia, Upper & Central Volga	NAEU062R	010-C1336-30	\$159.99	NPEU062R	010-C1336-40	\$249.99
EU063R	Black Sea & Azov Sea	NSEU063R	010-C1258-20	\$159.99	NVEU063R	010-C1258-00	\$249.99	EU063R	Black Sea & Azov Sea	NAEU063R	010-C1337-30	\$159.99	NPEU063R	010-C1337-40	\$249.99
EU064R	Greenland	NSEU064R	010-C1259-20	\$159.99	NVEU064R	010-C1259-00	\$249.99	EU064R	Greenland	NAEU064R	010-C1338-30	\$159.99	NPEU064R	010-C1338-40	\$249.99
EU066R	Alpine, Lakes & Rivers	NSEU066R	010-C1261-20	\$159.99	NVEU066R	010-C1261-00	\$249.99	EU066R	Alpine, Lakes & Rivers	NAEU066R	010-C1340-30	\$159.99	NPEU066R	010-C1340-40	\$249.99
EU067R	Sweden, Lakes & Rivers	NSEU067R	010-C1262-20	\$159.99	NVEU067R	010-C1262-00	\$249.99	EU067R	Sweden, Lakes & Rivers	NAEU067R	010-C1341-30	\$159.99	NPEU067R	010-C1341-40	\$249.99
EU068R	Russia, White Sea	NSEU068R	010-C1263-20	\$159.99	NVEU068R	010-C1263-00	\$249.99	EU068R	Russia, White Sea	NAEU068R	010-C1342-30	\$159.99	NPEU068R	010-C1342-40	\$249.99
EU069R	Caspian Sea & Lower Volga River	NSEU069R	010-C1264-20	\$159.99	NVEU069R	010-C1264-00	\$249.99	EU069R	Caspian Sea & Lower Volga River	NAEU069R	010-C1343-30	\$159.99	NPEU069R	010-C1343-40	\$249.99
EU070R	Russia, Lakes & Rivers	NSEU070R	010-C1265-20	\$159.99	NVEU070R	010-C1265-00	\$249.99	EU070R	Russia, Lakes & Rivers	NAEU070R	010-C1344-30	\$159.99	NPEU070R	010-C1344-40	\$249.99
EU071R	Norway, Lakes & Rivers	NSEU071R	010-C1266-20	\$159.99	NVEU071R	010-C1266-00	\$249.99	EU071R	Norway, Lakes & Rivers	NAEU071R	010-C1345-30	\$159.99	NPEU071R	010-C1345-40	\$249.99
EU072R	U.K. & Ireland Lakes & Rivers	NSEU072R	010-C1267-20	\$159.99	NVEU072R	010-C1267-00	\$249.99	EU072R	U.K. & Ireland Lakes & Rivers	NAEU072R	010-C1346-30	\$159.99	NPEU072R	010-C1346-40	\$249.99



GARMIN NAVIONICS VISION+



NAVIONICS+

NAVIONICS PLATINUM+

REGION	DESCRIPTION	ID CODE	PART NUMBER	MSRP	ID CODE	PART NUMBER	MSRP	REGION	DESCRIPTION	ID CODE	PART NUMBER	MSRP	ID CODE	PART NUMBER	MSRP
EU073R	Italy, Lakes & Rivers	NSEU073R	010-C1268-20	\$159.99	NVEU073R	010-C1268-00	\$249.99	EU073R	Italy, Lakes & Rivers	NAEU073R	010-C1347-30	\$159.99	NPEU073R	010-C1347-40	\$249.99
EU074R	England, South Coast	NSEU074R	010-C1269-20	\$159.99	NVEU074R	010-C1269-00	\$249.99	EU074R	England, South Coast	NAEU074R	010-C1348-30	\$159.99	NPEU074R	010-C1348-40	\$249.99
EU075R	Ireland, West Coast	NSEU075R	010-C1233-20	\$159.99	NVEU075R	010-C1233-00	\$249.99	EU075R	Ireland, West Coast	NAEU075R	010-C1312-30	\$159.99	NPEU075R	010-C1312-40	\$249.99
EU076R	Benelux & Germany, West	NSEU076R	010-C1242-20	\$159.99	NVEU076R	010-C1242-00	\$249.99	EU076R	Benelux & Germany, West	NAEU076R	010-C1321-30	\$159.99	NPEU076R	010-C1321-40	\$249.99
EU077R	Denmark & Germany, North	NSEU077R	010-C1243-20	\$159.99	NVEU077R	010-C1243-00	\$249.99	EU077R	Denmark & Germany, North	NAEU077R	010-C1322-30	\$159.99	NPEU077R	010-C1322-40	\$249.99
EU078R	Oslo, Skagerrak & Haugesund	NSEU078R	010-C1244-20	\$159.99	NVEU078R	010-C1244-00	\$249.99	EU078R	Oslo, Skagerrak & Haugesund	NAEU078R	010-C1323-30	\$159.99	NPEU078R	010-C1323-40	\$249.99
EU079R	Sweden, Southeast	NSEU079R	010-C1247-20	\$159.99	NVEU079R	010-C1247-00	\$249.99	EU079R	Sweden, Southeast	NAEU079R	010-C1326-30	\$159.99	NPEU079R	010-C1326-40	\$249.99
EU080R	France, Lakes & Rivers	NSEU080R	010-C1256-20	\$159.99	NVEU080R	010-C1256-00	\$249.99	EU080R	France, Lakes & Rivers	NAEU080R	010-C1335-30	\$159.99	NPEU080R	010-C1335-40	\$249.99
EU081R	Baltic Sea, East Coast	NSEU081R	010-C1260-20	\$159.99	NVEU081R	010-C1260-00	\$249.99	EU081R	Baltic Sea, East Coast	NAEU081R	010-C1339-30	\$159.99	NPEU081R	010-C1339-40	\$249.99
EU620L	Greenland & Iceland	NSEU620L	010-C1270-20	\$249.99	NVEU620L	010-C1270-00	\$349.99	EU620L	Greenland & Iceland	NAEU620L	010-C1349-30	\$249.99	NPEU620L	010-C1349-40	\$349.99
EU628L	U.K., Ireland & Holland	NSEU628L	010-C1271-20	\$249.99	NVEU628L	010-C1271-00	\$349.99	EU628L	U.K., Ireland & Holland	NAEU628L	010-C1350-30	\$249.99	NPEU628L	010-C1350-40	\$349.99
EU643L	Mediterranean & Black Sea	NSEU643L	010-C1272-20	\$249.99	NVEU643L	010-C1272-00	\$349.99	EU643L	Mediterranean & Black Sea	NAEU643L	010-C1351-30	\$249.99	NPEU643L	010-C1351-40	\$349.99
EU644L	Baltic Sea	NSEU644L	010-C1273-20	\$249.99	NVEU644L	010-C1273-00	\$349.99	EU644L	Baltic Sea	NAEU644L	010-C1352-30	\$249.99	NPEU644L	010-C1352-40	\$349.99
EU645L	Skagerrak & Kattegat	NSEU645L	010-C1274-20	\$249.99	NVEU645L	010-C1274-00	\$349.99	EU645L	Skagerrak & Kattegat	NAEU645L	010-C1353-30	\$249.99	NPEU645L	010-C1353-40	\$349.99
EU646L	Europe, Central & West	NSEU646L	010-C1275-20	\$249.99	NVEU646L	010-C1275-00	\$349.99	EU646L	Europe, Central & West	NAEU646L	010-C1354-30	\$249.99	NPEU646L	010-C1354-40	\$349.99
EU649L	Norway	NSEU649L	010-C1276-20	\$249.99	NVEU649L	010-C1276-00	\$349.99	EU649L	Norway	NAEU649L	010-C1355-30	\$249.99	NPEU649L	010-C1355-40	\$349.99
EU652L	Russia, West	NSEU652L	010-C1277-20	\$249.99	NVEU652L	010-C1277-00	\$349.99	EU652L	Russia, West	NAEU652L	010-C1356-30	\$249.99	NPEU652L	010-C1356-40	\$349.99
PC012L	Australia & New Zealand	NSPC012L	010-C1278-20	\$239.99	NVPC012L	010-C1278-00	\$349.99	PC012L	Australia & New Zealand	NAPC012L	010-C1357-30	\$239.99	NPPC012L	010-C1357-40	\$349.99
PC014L	Pacific Islands	NSPC014L	010-C1279-20	\$239.99	NVPC014L	010-C1279-00	\$349.99	PC014L	Pacific Islands	NAPC014L	010-C1358-30	\$239.99	NPPC014L	010-C1358-40	\$349.99
PC026R	Australia, West	NSPC026R	010-C1280-20	\$129.99	NVPC026R	010-C1280-00	\$239.99	PC026R	Australia, West	NAPC026R	010-C1359-30	\$129.99	NPPC026R	010-C1359-40	\$239.99
PC027R	Australia, Northeast	NSPC027R	010-C1281-20	\$129.99	NVPC027R	010-C1281-00	\$239.99	PC027R	Australia, Northeast	NAPC027R	010-C1360-30	\$129.99	NPPC027R	010-C1360-40	\$239.99
PC028R	Australia, Southeast	NSPC028R	010-C1282-20	\$129.99	NVPC028R	010-C1282-00	\$239.99	PC028R	Australia, Southeast	NAPC028R	010-C1361-30	\$129.99	NPPC028R	010-C1361-40	\$239.99
PC029R	New Zealand	NSPC029R	010-C1283-20	\$129.99	NVPC029R	010-C1283-00	\$239.99	PC029R	New Zealand	NAPC029R	010-C1362-30	\$129.99	NPPC029R	010-C1362-40	\$239.99
PC030R	New Caledonia	NSPC030R	010-C1284-20	\$129.99	NVPC030R	010-C1284-00	\$239.99	PC030R	New Caledonia	NAPC030R	010-C1363-30	\$129.99	NPPC030R	010-C1363-40	\$239.99

______ 10



GARMIN NAVIONICS VISION+

REGION	DESCRIPTION	ID CODE	PART NUMBER	MSRP	ID CODE	PART NUMBER	MSRP
SA004L	Mexico, Caribbean to Brazil	NSSA004L	010-C1285-20	\$199.99	NVSA004L	010-C1285-00	\$399.99
SA005L	Chile, Argentina & Easter Isl.	NSSA005L	010-C1286-20	\$199.99	NVSA005L	010-C1286-00	\$399.99
US001L	U.S. & Coastal Canada	NSUS001L	010-C1287-20	\$199.99			
US004R	Canada & Alaska	NSUS004R	010-C1288-20	\$149.99	NVUS004R	010-C1288-00	\$249.99
US005R	U.S. North	NSUS005R	010-C1289-20	\$149.99	NVUS005R	010-C1289-00	\$249.99
US006R	U.S. South	NSUS006R	010-C1290-20	\$149.99	NVUS006R	010-C1290-00	\$249.99
US007R	U.S. East	NSUS007R	010-C1291-20	\$149.99	NVUS007R	010-C1291-00	\$249.99
US008R	U.S. West	NSUS008R	010-C1292-20	\$149.99	NVUS008R	010-C1292-00	\$249.99



NAVIONICS+

NAVIONICS PLATINUM+

REGION	DESCRIPTION	ID CODE	PART NUMBER	MSRP	ID CODE	PART NUMBER	MSRP
SA004L	Mexico, Caribbean to Brazil	NASA004L	010-C1364-30	\$199.99	NPSA004L	010-C1364-40	\$399.99
SA005L	Chile, Argentina & Easter Isl.	NASA005L	010-C1365-30	\$199.99	NPSA005L	010-C1365-40	\$399.99
US001L	U.S. & Coastal Canada	NAUS001L	010-C1366-30	\$199.99			
US004R	Canada & Alaska	NAUS004R	010-C1367-30	\$149.99	NPUS004R	010-C1367-40	\$249.99
US005R	U.S. North	NAUS005R	010-C1368-30	\$149.99	NPUS005R	010-C1368-40	\$249.99
US006R	U.S. South	NAUS006R	010-C1369-30	\$149.99	NPUS006R	010-C1369-40	\$249.99
US007R	U.S. East	NAUS007R	010-C1370-30	\$149.99	NPUS007R	010-C1370-40	\$249.99
US008R	U.S. West	NAUS008R	010-C1371-30	\$149.99	NPUS008R	010-C1371-40	\$249.99

- 62



Standard Mapping cartography is compatible with select Garmin chartplotters and MFDs. These accessory cards provide highly detailed, locally sourced data with rich updated imagery to help you navigate your favorite areas with confidence. Available regions include Texas, Louisiana, Mississippi, Alabama and Florida. Choose from classic, premium or professional accessory cards.



CLASSIC PREMIUM PROFESSIONAL

TITLE	PART NUMBER	PRICE	PART NUMBER	PRICE	PART NUMBER	PRICE
FLORIDA ONE	010-C1192-00	\$299.99	010-C1193-00	\$399.99	010-C1194-00	\$499.99
FLORIDA KEYS	010-C1195-00	\$199.99	010-C1196-00	\$299.99	010-C1197-00	\$399.99
FLORIDA EAST PENINSULA	010-C1198-00	\$199.99	010-C1199-00	\$299.99	010-C1200-00	\$399.99
FLORIDA WEST PENINSULA	010-C1201-00	\$199.99	010-C1202-00	\$299.99	010-C1203-00	\$399.99
EMERALD COAST	010-C1189-00	\$199.99	010-C1190-00	\$299.99	010-C1191-00	\$399.99
GULF COAST	010-C1186-00	\$299.99	010-C1187-00	\$399.99	010-C1188-00	\$499.99
MISSISSIPPI SOUND	010-C1183-00	\$199.99	010-C1184-00	\$299.99	010-C1185-00	\$399.99
LOUISIANA ONE	010-C1162-00	\$299.99	010-C1163-00	\$399.99	010-C1164-00	\$499.99
LOUISIANA EAST	010-C1165-00	\$199.99	010-C1166-00	\$299.99	010-C1167-00	\$399.99
LOUISIANA CENTRAL	010-C1168-00	\$199.99	010-C1169-00	\$299.99	010-C1170-00	\$399.99
LOUISIANA WEST	010-C1171-00	\$199.99	010-C1172-00	\$299.99	010-C1173-00	\$399.99
TEXAS ONE	010-C1174-00	\$299.99	010-C1175-00	\$399.99	010-C1176-00	\$499.99
TEXAS EAST	010-C1180-00	\$199.99	010-C1181-00	\$299.99	010-C1182-00	\$399.99
TEXAS WEST	010-C1177-00	\$199.99	010-C1178-00	\$299.99	010-C1179-00	\$399.99
TEXAS ONE TEXAS EAST	010-C1171-00 010-C1174-00 010-C1180-00	\$199.99 \$299.99 \$199.99	010-C1172-00 010-C1175-00 010-C1181-00	\$299.99 \$399.99 \$299.99	010-C1173-00 010-C1176-00 010-C1182-00	\$399.99

- 64

